Specifics

AREA 7

*Address: 160 Lafayette Road Longitude: Latitude: 1806 Name: N/A *1841 Name: S. (25) & S.B. (21) Shaw 1892 Name: B. Shaw Current Owner: Shaw, Wallace A. Jr. Original Owner: Simeon B. Shaw (21) Date Built: 1819 *Existing: Yes Use *Current Use: Private Dwelling *Historic Use: Private Dwelling **Architectural Information** *Architectural Style: Georgian Architect/Builder:

Alterations: Facade on street - Greek Revival

Moved: No

Date:



Date: 6.4.2003

Time:

Foundation: Unknown

*Exterior Wall Material: Wooden Clapboards

Roofing: Asphalt Shingles

Chimney: Brick

Location of Chimney: Slope each side

Stories: Two and a half

Door Location: Center gable, center long side

Windows: 6 over 6

Replaced?: Unknown

Property

*Landscape Features: Campground area

Approximate Acreage:

*Exterior Buildings:

Comments

Form Recorded By

Name: Percy Annis

Organization: Hampton Historical Society

Date: 7.2003

Latitude:

Specifics

*Address: 212 Lafayette Road

Longitude:

1806 Name: N/A

*1841 Name: James Leavitt Esq. (16)

1892 Name: Mrs. E. Mace

Current Owner: Olbres, Anthony

Original Owner: Gen. Jonathan Moulton.

Date Built: 1769 *Existing: Yes

Use

*Current Use: Private Dwelling *Historic Use: Private Dwelling

Architectural Information

*Architectural Style: High Style Gorgian Architect/Builder: Alterations: Gambrel - roof ell Moved: Yes Date:

at least twice in 20th c.



Photograph: Digital Date: 8/16/2003 Time:

Foundation: Unknown

*Exterior Wall Material: Wooden Clapboards

Roofing: Asphalt Shingles

Chimney: Brick

Location of Chimney: Ridge paired

Stories: Two and a half

Door Location: Facade center

Windows: 6 over 6

Replaced?: Unknown

Property

*Landscape Features: Lawn And Shrubs

Approximate Acreage: Unknown

*Exterior Buildings: Garage

Comments

Jabez Towle (45) bought house 1843. His daughter owned it in 1892. Gambrel roof ell added in the 19th century.

Form Recorded By

Name: Percy Annis

Organization: Hampton Historical Society

Date: 7.2003

Latitude:

Specifics

*Address: 234 Lafayette Road

Longitude:

1806 Name: N/A

*1841 Name: David Towle Jr. (51)

1892 Name: O. A. Towle

Current Owner: Sanders and McDermott (8/03 for sale)

Original Owner:

Date Built: 1733?

*Existing: Yes

Use

*Current Use: Offices

*Historic Use: Private Dwelling

Architectural Information

*Architectural Style: Georgian

Architect/Builder:

Alterations: Additions and alterations for use as an office building

Moved: Yes

Date: c. 1820?



Photograph: Digital Date: 8/16/2003

Time:

Foundation:

*Exterior Wall Material: Wooden Clapboards

Roofing:

Chimney:

Location of Chimney:

Stories: Two and a half

Door Location: Facade center

Windows:

Replaced?: Yes

Property

*Landscape Features: Commercial Lot

Approximate Acreage:

*Exterior Buildings:

Comments

Built in N. Hampton 1733 moved c. 1820. according to Helen Hobbs.

Form Recorded By

Name: Percy Annis

Organization: Hampton Historical Society

Date: 7.2003

Latitude:

Specifics

AREA 7

*Address: 400 Lafayette Road

Longitude:

1806 Name: T. Leavitt (25)

*1841 Name: Joseph Ballard, E(beneezer) Lawrence, esq. (1)

1892 Name: Perry Estate

Current Owner:

Original Owner:

Date Built: 1785

*Existing: Yes

Use

*Current Use: Offices

*Historic Use: Private Dwelling

Architectural Information

*Architectural Style: Georgian

Architect/Builder:

Alterations:Bay window, 2 entrances on S. side, addition & door on N. Dormers, doorway,Moved:NoDate:



Photograph: Digital	
Date: 8/16/2003	Time:

Foundation: Granite

*Exterior Wall Material: Vinyl Siding

Roofing: Slate

Chimney: 2 Brick plastered

Location of Chimney: Ridge paired

Stories: Two and a half

Door Location: Center east facade

Windows: Modern

Replaced?: Yes

Property

*Landscape Features: Granite block steps, commercial lot

Approximate Acreage: Less than 1

*Exterior Buildings: none

Comments

Dow, p. 332, refers to Joseph Ballard as "of Boston" but "long a landed proprietor and summer resident of Hampton". Clarissa Leavitt (1800-1879), daughter of Thomas Leavitt (25), married Joseph Ballard "of Boston."

Form Recorded By

Name: E Aykroyd

Organization: Hampton Heritage Commission

Date: 8/9/2003



A view of the house from the southeast showing the south side and the grounds.

Latitude:

Specifics

*Address: 413 Lafayette Road

Longitude:

1806 Name: N/A

*1841 Name: Samuel Dearborn (36) or John Mason (10)

1892 Name: J.G. Brown

Current Owner:

Original Owner:

Date Built: Early 19th C. *Existing: Yes

Use

*Current Use: Private Dwelling

*Historic Use: Private Dwelling

Architectural Information

*Architectural Style: Cape, changed to Greek Revival

Architect/Builder:

Alterations: House appears to have been re-oriented to face street, original door removed. Moved: No Date:



Photograph: Digital Date: 8/9/2003

Time: 16:00

Foundation: Granite on fieldstone

*Exterior Wall Material: Vinyl Siding

Roofing: Asphalt Shingles

Chimney: 2 Brick

Location of Chimney: Ridge paired

Stories: One and a half

Door Location: Off center gable (west) side.

Windows:

Replaced?: Yes

Property

*Landscape Features: Gravel area, little lawn

Approximate Acreage: Less than 1

*Exterior Buildings: None

Comments


Form Recorded By

Name: E Aykroyd

Organization: Hampton Heritage Commission

Date: 8/9/2003

Specifics	3
*Address: 490 Lafayette Road	Sounded one Briek or constelle
Longitude: Latitu	ide:
1806 Name: J. Lane	
*1841 Name: Joshua Lane Esq. (16)	
1892 Name: E. W. Lane	
Current Owner: Higgins Family	
Original Owner: Ebenezer Lane (10)	
Date Built: Late 18th c *Existing: Y	es
Use	
*Current Use: Restaurant and Hotel	
*Historic Use: Farmhouse	
Architectural Information	
*Architectural Style: Georgian	
Architect/Builder:	
Alterations: See comments	
Moved: Yes Date:	1931



Foundation: Brick or concrete

*Exterior Wall Material: Wooden Clapboards

Roofing: Asphalt Shingles

Chimney: Brick

Location of Chimney: W. side, N. exterior (new)

Stories: Three

Door Location: Origonally center facade

Windows: Modern

Replaced?: Yes

Property

*Landscape Features: Commercial parking lot

Approximate Acreage: Less than 1

*Exterior Buildings: None

Comments

Bought by Albert Lamie in 1931; house lifted & turned to face Lafayette Road; new building for restaurant added below; See Randall, 614-620 for further information.

Form Recorded By

Name: E Aykroyd

Organization: Hampton Heritage Commission

Date: 8.9.03




The former Joshua Lane Store in now incorporated into the Lamie's Tavern complex to such a degree that the structure joining it to the original tavern is now larger than the store was.



The peak on the right of Lamie's Tavern is a part of the original structure which was raised and turned 90 degrees.



This view of Lamie's Tavern from Lafayette Road shows the red portion which was the original structure.



A view of Lamie's Tavern in 1938 showing the two buildings before they "grew together".

Specifics

*Address:

Longitude:

495 Lafayette Road Latitude: 1806 Name: P. Towle *1841 Name: David and Simon (54) Towle 1892 Name: Mrs. M. A. Brewster Current Owner: Robert and Edith Webber Original Owner: Philip Towle (29) Date Built: 1763 *Existing: Yes

Use

*Current Use: Private Dwelling

*Historic Use: Private Dwelling

Architectural Information

*Architectural Style: Georgian

Architect/Builder:

Additions to back, door added on N. side. Alterations:

Moved: No

Date:



Photograph: Film Date: 7/7/2003

Time:

Foundation: Granite

*Exterior Wall Material: Vinyl Clapboards

Roofing: Asphalt Shingles

Chimney: Brick - 2

Location of Chimney: Interior ridge

Stories: Two and a half

Door Location: Facade center

Windows: 9 over 6, 6 over 6

Replaced?: No

Property

*Landscape Features: Garden area

Approximate Acreage: 1

*Exterior Buildings: Large barn to rear used as antique store.

Comments

Large closets and brick hearths. Some exposed beams on 2nd floor. House seems to be later than 1763 - presumably added to & altered.

Form Recorded By

Name: G. Larivee

Organization: Troop 177

Date: 7/7/03



Aview of the house from the south showing the ell and the entrance to the cellar.



A postcard view of the house and barn taken possibly in the 1940's. (Prister Mrs. 14.6. Webber.)



South side taken about 1910. Notice hammock attached to front window sill. Person on right, Sarah Batchelder. Girl on left Bernice Russell, Sarah's neice and aunt to Virginia Taylor. (Photo Mrs. H.G. Webber, Text Virginia Taylor)



Towle House taken about 1910 or 1912 (no hammock attached to window and different shutter arrangement). The woman standing in the picture is possibly Sarah Batchelder. (Photo Mrs. H.G. Webber, Text Virginia Taylor)



North side before the entrance door was cut in. Picture taken in 1931. (Photo Mrs. H.G. Webber, Text Virginia Taylor)



Dining room. Door on left into hall. Door on right to kitchen. Kitchen used by Sarah Miller Batchelder from 1891 up to sale of house in 1938. Picture taken before 1933. (Photo Mrs. H.G. Webber, Text Virginia Taylor)



South front living room. Left hand door to entrance hall being blocked by wicker chair. Picture taken before 1933. (Photo Mrs. H.G. Webber, Text Virginia Taylor)



South front living room. Picture taken before 1933. (Photo Mrs. H.G. Webber, Text Virginia Taylor)

Specifics

Longitude:

699 Lafayette Road *Address:

Latitude:

1806 Name: N/A

*1841 Name: Simon Lane (24)

1892 Name: I. E. Lane

Current Owner:

Date Built: 1830?

Original Owner: Jeremiah Lane

*Existing: Yes

Use

*Current Use: Offices

*Historic Use: Workshop

Architectural Information

*Architectural Style: Greek Revival

Architect/Builder:

Front porch, basement bulkhead; reoriented? Alterations: Date:

Moved: No

- Hosed Ten

Photograph: Film Date: 6/15/2003

Ti	m	P.
		••

Foundation: Field Stone, porch on brick

*Exterior Wall Material: Wooden shingles

Roofing: Asphalt Shingles

Chimney: Brick

Location of Chimney: Ridge center

Stories: One and a half

Door Location: Facade center

Windows: Modern

Replaced?: Yes

Property

*Landscape Features: Commercial lot

Approximate Acreage:

*Exterior Buildings: None

Comments

New deck on back, interior altered for commercial use. Front porch opens to 1sr floor. This building may have been built origionally for a workshop.

Form Recorded By

Name: Ken Lobdell

Organization: Troop 177

Date: 6/15/03



A view from the west showing how the transformation from an old house to a business establishment was facilitated by making the main entrance on the west side.



A view of the building from the northeast.

Specifics

AREA 4

*Address: 724 Lafayette Road Longitude: Latitude: 1806 Name: N/A *1841 Name: Reuben Seavey (1) 1892 Name: G. W. Dearborn? Current Owner: Original Owner: Josiah Lane (18) *Existing: Yes Date Built: c. 1810 Use *Current Use: Offices *Historic Use: Private Dwelling **Architectural Information** *Architectural Style: Georgian Architect/Builder: Addition, ell on back, door on south side, Alterations: Date: Moved: No



Date:

Time:

Foundation: Granite

*Exterior Wall Material: Wooden Clapboards

Roofing: Asphalt Shingles

Chimney: Unknown

Location of Chimney: Removed

Stories: Two

Door Location: Facade center

Windows: 6 over 6

Replaced?: Yes

Property

*Landscape Features: Trees, bushes, parking lot

Approximate Acreage: Less than 1

*Exterior Buildings:

Comments

Form Recorded By

Name: Ken Lobdell

Organization: Troop 177

Date: 8/2003

Specifics

*Address: 838 Lafayette Road

Longitude: Latitude:

1806 Name: L. Towle (?) see comments

*1841 Name: Thomas Lane

1892 Name: A. Norris

Current Owner:

Original Owner:

Date Built: c. 1825

*Existing: Yes

Use

*Current Use: Commercial

*Historic Use: Private Dwelling

Architectural Information

*Architectural Style: Georgian

Architect/Builder:

Alterations:19th c. ell (part demolished 2001) altered bay window, door added on frontMoved:NoDate:



Photograph: Film Date: 8/1/2003

Time:

Foundation: Granite

*Exterior Wall Material: Vinyl Clapboards

Roofing: Asphalt Shingles

Chimney: Brick - 3

Location of Chimney: Ridge paired

Stories: Two

Door Location: Facade center

Windows: 6 over 6

Replaced?: Yes

Property

*Landscape Features: Commercial lot

Approximate Acreage:

*Exterior Buildings: Barn now used as restaurant

Comments

Connecting ell demolished 2001.

Thomas Lane "lived where Abbott Norris now lives." (Dow 807) Dow says that John Towle(7) lived "on the Norris place." His son Lemuel (35) is on the 1806 map - he may have built an earlier house here, or this is a remodeled version?

Form Recorded By

Name: Ken Lobdell

Organization: Troop 177

Date: 8/1/2003




A view of the building from the east.



A view of the building from the west. The front of the building faced south despite the location of any roads, a common feature of early construction in Hampton.

Specifics

*Address: 852 Lafayette Road Longitude: Latitude: 1806 Name: James Towle (24)? see comments *1841 Name: David Moulton (56) 1892 Name: A.G. Harris Current Owner: Original Owner: Date Built: Circa 1800 *Existing: Yes Use *Current Use: Offices *Historic Use: Private dwelling **Architectural Information** *Architectural Style: Georgian Architect/Builder: Additions south side Alterations: Moved: No Date:



Foundation: Granite

*Exterior Wall Material: Wooden Clapboards

Roofing: Asphalt Shingles

Chimney: Brick

Location of Chimney: Ridge center

Stories: Two and a half

Door Location: Facade center

Windows: 9 over 6, 6 over 6

Replaced?: No

Property

*Landscape Features: Millstone in front yard

Approximate Acreage:

*Exterior Buildings:

Comments

Building has considerable alterations.

Dow, 1005, says that James Towle lived on the David Moulton place (now Harris)"

Form Recorded By

Name: Ken Lobdell

Organization: Troop 177

Date: 8/1/2003



Another example of the business transition of a house which was built facing south.

Specifics

*Address: 868 Lafayette Road - Barn

Longitude:

1806 Name: N/A

Latitude:

*1841 Name: David C. Marston (60)

1892 Name:

Current Owner:

Original Owner: David Marston

Date Built: 19th Century *Existing: Yes

Use

*Current Use: Unknown, Barn all that remains

*Historic Use: Barn

Architectural Information


*Architectural Style: Single gable, post and beam.

Architect/Builder:

Alterations:

Moved: Yes

Date:



Photograph: Film Date: 6/15/2003

Time:

Foundation: Cement

*Exterior Wall Material: Wooden Clapboards

Roofing: Asphalt Shingles

Chimney: None

Location of Chimney: Not applicable

Stories: Two

Door Location: Side elevation

Windows: 2

Replaced?: Yes

Property

*Landscape Features: Rest of property is commercial

Approximate Acreage:

*Exterior Buildings:

Comments

House moved to Rye, barn left and moved/lifted for new foundation. Building in poor condition.

Form Recorded By

Name: Ken Lobdell

Organization: Troop 177

Date: 6/15/03

Specifics

*Address: 871 Lafayette Road

Longitude:

Latitude:

1806 Name: N/A

*1841 Name: William D. Goss (2)

1892 Name: C. H. Turner

Current Owner:

Original Owner: William Goss

Date Built: c. 1830 *Existing: Yes

Use

*Current Use: Apartments & Offices

*Historic Use:

Architectural Information

*Architectural Style: Cape with Greek and Gothic Revival elements Architect/Builder: Alterations: Extensive additions and alterations for commercial and apartment use.

Moved: No

Date:



Photograph: Film Date: 6/15/2003

Time:

Foundation: Field Stone

*Exterior Wall Material: Wooden Clapboards

Roofing: Asphalt Shingles

Chimney: Brick - 2

Location of Chimney: Ridge center

Stories: Two

Door Location: Facade center

Windows: 6 over 6

Replaced?: Yes

Property

*Landscape Features: Bushes, shrubs, trees, commercial lot.

Approximate Acreage: Less than 1

*Exterior Buildings: Barn now connected to main building

Comments

Form Recorded By

Name: Ken Lobdell

Organization: Troop 177

Date: 6/15/03



A view from the southwest showing gothic revival detailing which was added during remodeling.



A view from the north showing, despite the vegetation, how owners continued to build additional structures upon the original house.